



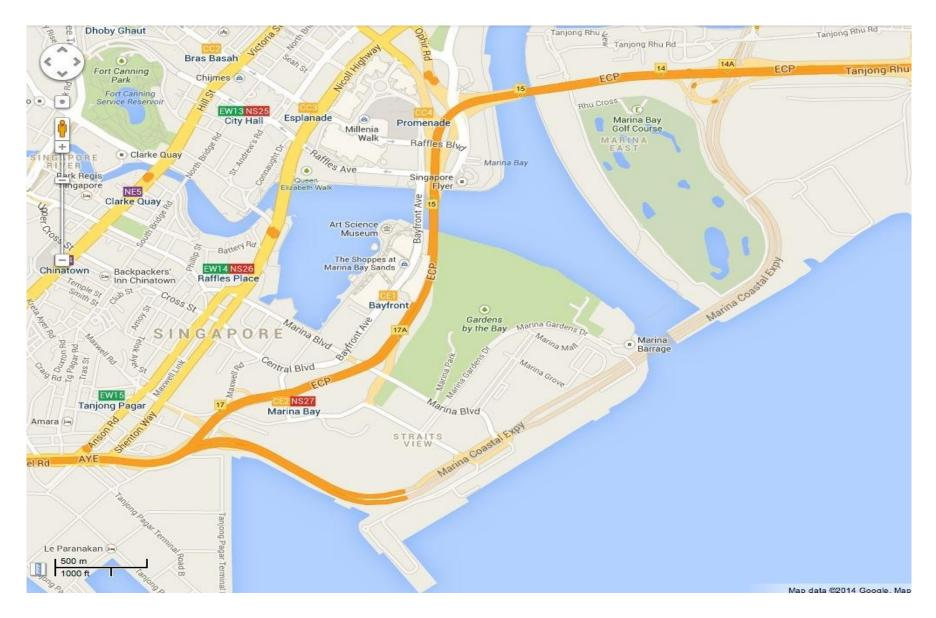
### **A Last Mile Problem**

### A 'Live' Case Study of Marina Coastal Expressway

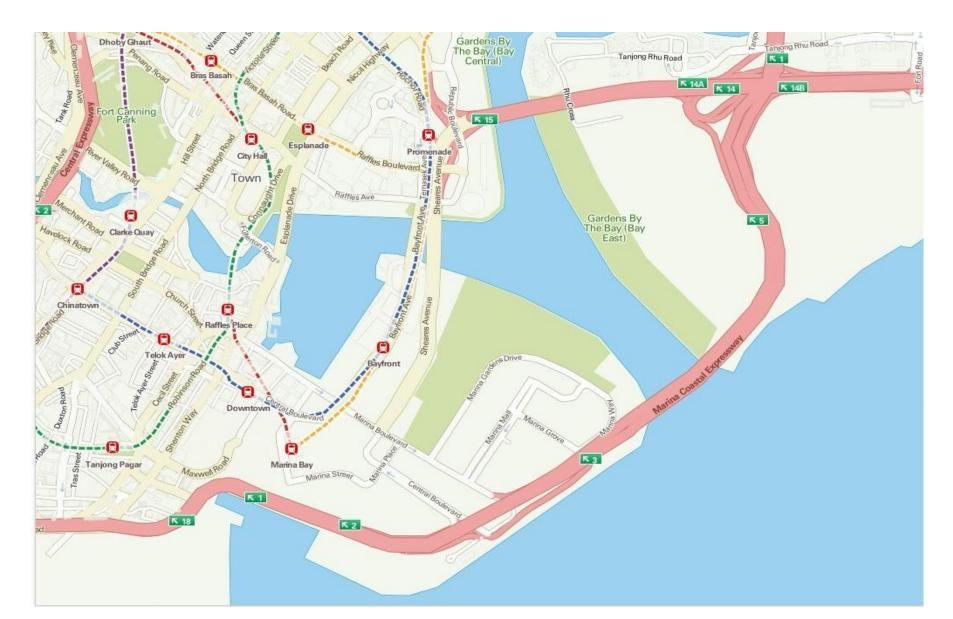
This case was prepared by Vignesh Louis Naidu under the guidance of Donald Low, Lee Kuan Yew School of Public Policy (LKY School), National University of Singapore and has been funded by the LKY School. The case does not reflect the views of the sponsoring organisation nor is it intended to suggest correct or incorrect handling of the situation depicted. The case is not intended to serve as a primary source of data and is meant solely for class discussion.

Copyright © 2014 by the Lee Kuan Yew School of Public Policy at the National University of Singapore. All rights reserved. This publication can only be used for teaching purposes.

### **Original East-West Route**




### **Marina Coastal Expressway**



# **The Last Mile Problem**

- Opened on 29<sup>th</sup> Dec 2013 (Sunday)
- On 30<sup>th</sup> Dec 2013
  - Jams and gridlock
  - Insufficient road signs
  - Drivers stopping to ask traffic wardens for directions, contributing to bottlenecks









# **The Last Mile Problem**

- Commuters were very unhappy with the situation
  - Complaints on social media sites
  - Taxi drivers unfamiliar with the new route







Wayne Rée @waynereewrites 38m Hell, that's the MCE's new slogan. "Marina Coastal Expressway: It's Faster Than Running, Right, Folks?"

Followed by Joe Augustin and 1 other

Expand

Reply 13 Retweet \* Favorite \*\*\* More

COMFORT TRANSPO	RTATION
Contraction of the local division of the loc	
TRIP NO	
START 30/12/201	3 07:30
END 30/12/201	
DISTANCE RUN	44.9 KM
METER FARE \$	44.55
METER FARE \$ ERP \$ ADV BOOKING \$ PEAK HOUR 25% \$ TOTAL FARE \$	10.50
ADV BOOKING \$	8.00
PEAK HOUR 25% \$	11.15
TOTAL FARE \$	74.20
AMOUNT PAID \$	74.20
The formation of the	

### LTA's Original Communication Efforts Public Video



### http://www.youtube.com/watch?v=HUihpEZuzx8

## LTA's Original Communication Efforts Travel Advisory

### With The Marina Coastal Expressway (MCE)

### Opening on 29 December 2013, from 9am

Singapore's tenth expressway, the MCE, will open to traffic from 9.00am on Sunday, 29 December 2013. It will be the strategic east-west high capacity road link between the Kallang-Paya Lebar Expressway (KPE), East Coast Parkway (ECP) and the Ayer Rajah Expressway (AYE). Spanning 5km, some 3.6km or three quarters of the MCE is underground, including a 420m-long tunnel below the seabed – a first of its kind in Singapore.

**G**Besides improving road connectivity and accessibility into the Marina downtown, more importantly, the MCE will allow us to fulfil the vision of creating a better city.

99

Exit 1

Slip roads

Maxwell Road

een MCE and

**Final Road Network in Marina South** 

to be completed in 3rd Quarter 2014.

Exit 2

Mr Chua Chong Kheng Deputy Chief Executive Land Transport Authority

### EXCITING OPPORTUNITIES FOR MARINA DOWNTOWN

Built in anticipation of the future development of the Marina Bay area, the MCE will help enhance it into a quality live-work-play precinct. How so? The MCE allows the freeing up of valuable land space currently occupied by the ECP that has potential for many other exciting possibilities in the Marina downtown area.

This freed-up land allows for the creation of a new CBD, with the Marina Bay area as a seamless extension of the existing financial district.

### CROSS-ISLAND COMMUTE MADE EASIER

A five-lane expressway in both directions, besides offering motorists a smoother connection between the eastern and western parts of the island, the MCE will also provide them with a direct access to the heart of the downtown at Marina South through new connections with Central Boulevard, Marina Boulevard and Maxwell Road.



### ROAD CHANGES FOR A BETTER CITY

- Marina Downtown

   Removal of a section of the ECP from Marina
   Boulevard to Prince Edward Boad
- Conversion of a stretch of the ECP west of Benjamin Sheares Bridge to a major arterial road and renamed as Sheares Avenue – this will bring traffic from the ECP directly into the CBD and connect with Central Boulevard and Marina Boulevard

### Fort Road

- Use Fort Road interchange to connect directly to the MCE to travel to the city or to the west
- Existing connection to the ECP (towards City) from Fort Road to be removed due to insufficient distance for safe filtering into the expressway when the MCE opens

 Consider other alternatives, such as via Nicoll Highway, or travel on the East Coast Park Service Road to make a U-turn to join the ECP further east

### **Ophir** Road

- Those using Ophir Road to get to Sheares Avenue will first have to enter the CBD, before they can get to the MCE
- Motorists exiting MCE to Central Boulevard, and using Sheares Avenue to connect to the Rochor Road exit will also have to enter the CBD first

Depending on their eventual destinations, motorists can consider alternative routes around the CBD cordon to rejoin the expressway.

### LTA's Original Communication Efforts Travel Advisory

### **Motorists' Handy Guide Travelling Between Expressways** From To Routes From To Routes KPE - MCE - AYE AYE - MCE - Exit 5 - ECP KPE ECP AYE AYE ECP - Exit 14B - MCE - AYE KPE AYE - MCE - KPE ECP Travelling in and out of the CBD From То Routes From To Routes KPE - MCE - Exit 3 - Central Blvd AYE - MCE - Exit 2 - Central Blvd Marina Bay Marina Bay Financial Centre KPE - Exit 1 - ECP - Sheares Ave - Central Blvd Financial Centre AYE - Exit 2B (AYE) - Keppel Rd - Anson Rd (MBFC) area ECP - Sheares Ave - Central Blvd (MBFC) area AYE - CTE - Exit 2 (CTE) - Merchant Rd KPE - MCE - Exit 3 - Central Blvd AYE - MCE - Exit 2 - Central Blvd **Raffles Place/** KPE - Exit 1 - ECP - Sheares Ave - Central Blvd Shenton Way AYE FCP/KPF **Raffles Place**/ AYE - Exit 2B (AYE) - Keppel Rd - Anson Rd ECP - Sheares Ave - Central Blvd Shenton Way ECP - Exit 15 - Rochor Rd - Temasek Blvd AYE - CTE - Exit 2 (CTE) - Merchant Rd Suntec/ Marina Centre KPE - Exit 1 - ECP - Exit 15 - Rochor Rd - Temasek Blvd Suntec/ AYE - MCE - Exit 2 - Central Blvd - Bayfront Ave Marina Centre KPE - MCE - Exit 1 - Maxwell Rd Maxwell Rd Maxwell Rd No change in travel routes ECP - Exit 14B - MCE - Exit 1 - Maxwell Rd Marina Blvd - MCE - AYE Marina Blvd - MCE - Exit 5 - ECP (Changi) Marina Bay Marina Bay **Financial Centre** Marina Blvd - MCE - KPE **Financial Centre** Shenton Way - Keppel Rd - AYE (MBFC) area (MBFC) area Marina Blvd - Sheares Ave - ECP - ECP (Changi) or KPE Merchant Rd - CTE - AYE Marina Blvd - MCE - Exit 5 - ECP (Changi) Marina Blvd - MCE - AYE **Baffles Place**/ Marina Blvd - MCE - KPE AYE ECP/KPE Raffles Place/ Shenton Way Shenton Way - Keppel Rd - AYE Shenton Way Marina Blvd - Sheares Ave - ECP - ECP (Changi) or KPE Merchant Rd - CTE - AYE Suntec/ Republic Blvd - Ophir Rd - ECP - ECP (Changi) or KPE Marina Centre Suntec/ Bayfront Ave - Marina Blvd - MCE - AYE Marina Centre Maxwell Rd - MCE - Exit 5 - ECP (Changi) Maxwell Rd No change in travel route Maxwell Rd Maxwell Rd - MCE - KPE

### **Drive Safely in the MCE Tunnel**



Keep within the speed limit of 80 kmh

Tu	m on Lights
a	vd FM Radio
	(Up IM)
6	



tailgating

Switch on your headlights & Turn on your radio (Local/BBC)



Heavy vehicles keep left







Land Transport Authority We Keep Your World Moving

Don't drive on road shoulder



During emergency, contact LTA at 1800-CALL LTA (1800-2255 582).



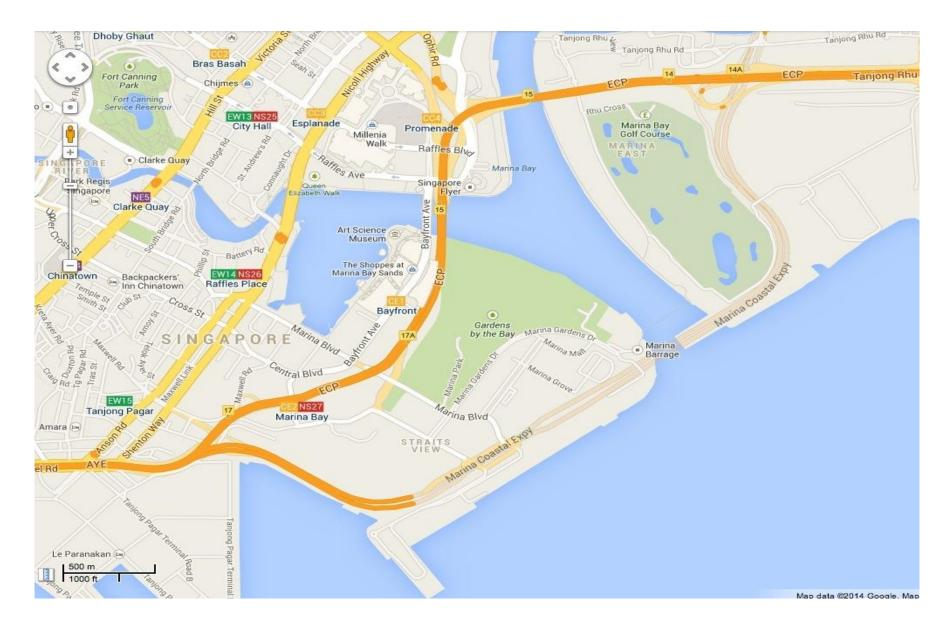
### **The Last Mile Problem**

• What was wrong or inadequate about LTA's communication efforts?

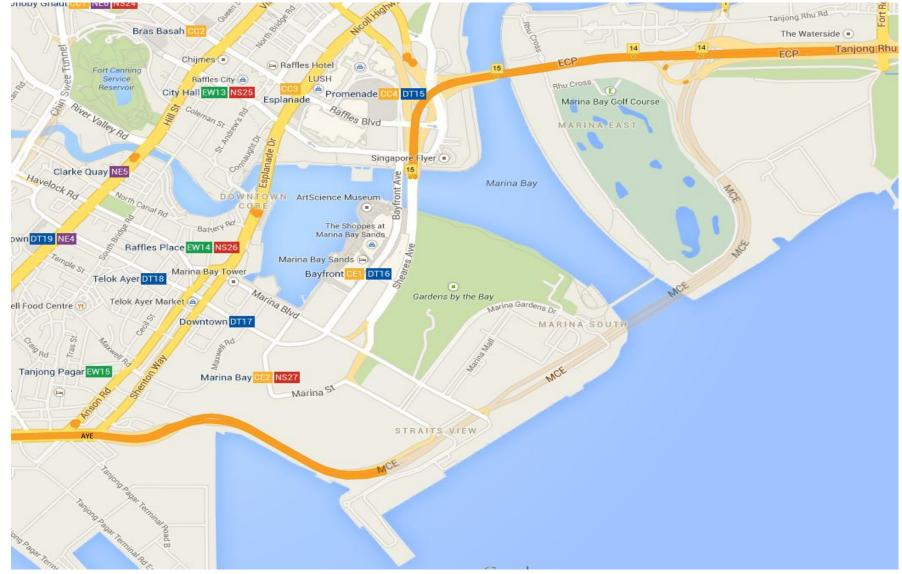
• Using behavioural insights, what would you have done differently?

### End of Part 1


### **Original East-West Route**



# New Route: where would you expect motorists to be confused?



### A Motoring Journalist's Opinion



### http://www.youtube.com/watch?v=6xr3jreE9QQ

### LTA's Recovery Efforts 31<sup>st</sup> Dec 2013

- Expansion of a stretch of Central Boulevard from 2 to 4 lanes
- Posting of more visible (and salient) temporary road signs
- Continued deployment of traffic wardens to help direct motorists
- Revised travel advisory published in all major newspapers (in all 4 national languages)



### Lui Tuck Yew 31 December 2013 · Singapore, Singapore · @

Traffic flow along the MCE was smoother yesterday evening and this morning, partly helped by the lower traffic volume today and motorists becoming more familiar with the MCE. LTA also made some immediate adjustments and these have helped. A short stretch of Central Boulevard has been converted from two to four lanes, improvements were made to signages and the timing of some traffic lights has been adjusted to facilitate traffic flow.

Over the next few days, LTA will continue to make further improvements. It will put out more advisories through multiple channels to guide motorists on the best way to reach their destinations. In order to minimise last minute weaving action that slows down traffic, it will also give motorists more information on how far the next exit / turn-off is and which lanes to take.

LTA will continue to monitor the traffic situation along MCE and put in more resources to ensure that traffic will be smooth on 2 Jan when work and school resume. To help all of us become more familiar with the changes, let me share a short video clip that LTA released a few months back. http://www.youtube.com/watch?v=HUihpEZuzx8.

Finally, let me wish all commuters, cyclists and motorists Happy New Year and safe and reliable journeys in 2014.



### Marina Coastal Expressway

Marina Coastal Expressway (MCE) is Singapore's 10th expressway and our first undersea tunne!! MCE will provide motorists with a seamless and direct connectio...

YOUTUBE.COM

Share

🖒 8 people like this.

A 2 shares

## LTA's Original Communication Efforts Travel Advisory

### With The Marina Coastal Expressway (MCE)

### Opening on 29 December 2013, from 9am

Singapore's tenth expressway, the MCE, will open to traffic from 9.00am on Sunday, 29 December 2013. It will be the strategic east-west high capacity road link between the Kallang-Paya Lebar Expressway (KPE), East Coast Parkway (ECP) and the Ayer Rajah Expressway (AYE). Spanning 5km, some 3.6km or three guarters of the MCE is underground, including a 420m-long tunnel below the seabed – a first of its kind in Singapore.

**G**Besides improving road connectivity and accessibility into the Marina downtown, more importantly, the MCE will allow us to fulfil the vision of creating a better city.

99

Exit 1

Slip roads

Maxwell Road

een MCE and

**Final Road Network in Marina South** 

to be completed in 3rd Quarter 2014.

Exit 2

Mr Chua Chong Kheng Deputy Chief Executive Land Transport Authority

### EXCITING OPPORTUNITIES FOR MARINA DOWNTOWN

Built in anticipation of the future development of the Marina Bay area, the MCE will help enhance it into a quality live-work-play precinct. How so? The MCE allows the freeing up of valuable land space currently occupied by the ECP that has potential for many other exciting possibilities in the Marina downtown area.

This freed-up land allows for the creation of a new CBD, with the Marina Bay area as a seamless extension of the existing financial district.

### CROSS-ISLAND COMMUTE MADE EASIER

A five-lane expressway in both directions, besides offering motorists a smoother connection between the eastern and western parts of the island, the MCE will also provide them with a direct access to the heart of the downtown at Marina South through new connections with Central Boulevard, Marina Boulevard and Maxwell Road.



### ROAD CHANGES FOR A BETTER CITY

- Marina Downtown

   Removal of a section of the ECP from Marina
   Boulevard to Prince Edward Road
- Conversion of a stretch of the ECP west of Benjamin Sheares Bridge to a major arterial road and renamed as Sheares Avenue – this will bring traffic from the ECP directly into the CBD and connect with Central Boulevard and Marina Boulevard

### Fort Road

- Use Fort Road interchange to connect directly to the MCE to travel to the city or to the west
- Existing connection to the ECP (towards City) from Fort Road to be removed due to insufficient distance for safe filtering into the expressway when the MCE opens

 Consider other alternatives, such as via Nicoll Highway, or travel on the East Coast Park Service Road to make a U-turn to join the ECP further east

### **Ophir** Road

- Those using Ophir Road to get to Sheares Avenue will first have to enter the CBD, before they can get to the MCE
- Motorists exiting MCE to Central Boulevard, and using Sheares Avenue to connect to the Rochor Road exit will also have to enter the CBD first

Depending on their eventual destinations, motorists can consider alternative routes around the CBD cordon to rejoin the expressway.

### LTA's Recovery Efforts Revised Travel Advisory

# Traffic Advisory For Motorists Using The Marina Coastal Expressway (MCE)

LTA has been monitoring traffic conditions since the opening of the MCE and making adjustments to improve traffic circulation in the road network adjoining MCE. More signs have been placed at key approaches to guide motorists. Motorists may also find the guide below useful when planning their journey.



Shenton Way)

### Discussion